Desktop Analysis for Sensitive Biological Resources

Bridge O-19-D

Colorado Department of Transportation Denver, Colorado

January 2021

Final

Prepared By:

Stanley Consultants, Inc. 8000 South Chester St, Ste 500 Centennial, Colorado 80112



Executive Summary

This report provides a summary of the potential impacts to natural resources for the replacement of Bridge O-19-D (the Project) located approximately 3.6 miles southwest of Model, Colorado. This report includes findings that a Design-Build Contractor may need to consider when bidding on the construction of the above referenced Project.

Key Findings

- The Project is located by the Luning Arroyo, which the Project bridge spans.
- Surface Waters
 - The Project has the potential to impact 0.1 acres (or 245 linear feet [ft]) of USACE jurisdictional tributaries (Figure 5).
- Sensitive Species
 - o The Project has no potential to impact species listed under the federal Endangered Species Act.
 - The Project has the potential to impact one species listed by Colorado Parks and Wildlife (CPW) as endangered or threatened.
 - Burrowing owl (*Athene cuniculalria*) State Threatened
 - o There is potential for Migratory Bird Treaty Act (MBTA) species and bats to occur
- Floodplains
 - The Project is not located within any Federal Emergency Management Agency (FEMA) floodplain (Figure 4) and will not require floodplain permitting.
- Shortgrass Prairie Initiative (SGPI)
 - o The Project is subject to the SGPI

Hazardous Waste

- o Both the railroad and aboveground storage tanks on the adjacent properties have the potential to have contaminated the surrounding soil.
- o Metals and petroleum products would be potential contaminants of concern.
- Archaeological, Historic and Paleontological Resources
 - These resources are being assessed by CDOT and will be provided under separate cover

Risks, Permits and Mitigation

• Surface Waters

- Avoidance of impacts to wetlands and waters are recommended wherever possible.
- o If any impacts to a USACE regulated surface water are anticipated for the Project
 - A Permit may be required under Section 404 of the Clean Water Act (Nationwide Permit [NWP] or Individual Permit (IP), depending on the level of impacts).
 - Mitigation measures for those impacts may be required, mitigation could include:
 - Construction best management practices such as stormwater silt fencing, construction procedures, etc.

Sensitive Species

- o Clearance of MBTA species may be required prior to construction. Coordination with CPW may be required if seasonal avoidance is not possible
- Clearance of bat species may be required prior to construction
- No consultation with the USFWS is anticipated.

Stormwater

- O Impacts over 1 acre require a General Permit for Stormwater Discharges Associated with Construction Activity (depending on the level of impacts) which need to be approved by Colorado Department of Public Health and Environment.
- Shortgrass Prairie Initiative (SGPI)
 - No in-stream work may occur March 1 to July 1
 - o No pesticide or herbicide may be used June 1 to September 31

Hazardous Waste

- The investigation has identified recognized environmental conditions that could impact the project area, and additional sampling is recommended to address the identified conditions.
- o Prior to any underground digging or soil disturbance, a utility locate should be called to prevent damage to any existing utilities within the PRA.

Table of Contents

1.	Intr	oduction	6
2.	Bac	kground	6
	2.1	Project Description	6
	2.2	Project Purpose and Need	7
3.	Pro	ject Review Area	7
	3.1	Land Use	7
	3.2	Water	7
	3.3	Physical Features	7
	3.4	Vegetation Community	8
	3.5	Wildlife Corridors	8
4.	Res	ource Analysis Methods	8
	4.1	Desktop Analysis	8
	4.2	Species Screening Analysis	8
	4.3	Field Survey	. 10
5.	Res	source Analysis Results	. 10
	5.1	Special Status Species	. 10
	5.2	MBTA Species	. 18
	5.3	BGEPA Species	. 18
	5.4	Wildlife	. 19
	5.5	Floodplain	. 19
	5.6	Potential Waters of the U.S.	. 20
	5.6.	1 Wetlands	. 20
	5.6.	2 Non-wetland Waters	. 20
	5.7	Stormwater	. 20
	5.8	Hazardous Waste	. 21
	5.9	Cultural Resources	. 21
6.	Dis	cussion/Recommendations	. 21
	6.1	Potential Impacts	. 21
	6.2	Avoidance and Mitigation Measures	. 22
	6.2.	1 MBTA	. 22
	6.2.	2 Wildlife	. 22

	6.2.3	Shortgrass Prairie Initiative	22		
	6.2.4	Hazardous Materials	23		
7.	Referenc	es	24		
List of Preparers					
		TABLES			
		al Status Species Screening Analysis			
Tab	le 2. Poter	tial for Occurrence of BGEPA* Species within the PRA	18		
		FIGURES			
Figu	ure 1 – Vio	cinity Map			
Figu	ure 2 – Pro	ject Review Area			
Figu	ure 3 – Wi	Idlife Linkages and Roadkill Records			
Figu	ure 4 – Aq	uatic Resources			
Figu	ure 5 – Pot	ential Waters and Wetlands of the U.S.			

ATTACHMENTS

Attachment A – Information for Conservation and Planning Report (IPaC)

 $Attachment \ B-Preliminary \ Bat \ Assessment \ Guidelines \ for \ Bridges/Structures$

Attachment C – Hazardous Waste Memorandum

1. Introduction

Stanley Consultants, Inc. (Stanley) was retained by the Colorado Department of Transportation (CDOT) to assess the environmental resources present within the vicinity of Bridge O-19-D, which is scheduled to be replaced (the Project). The assessment of environmental resources presented in this desktop analysis is intended to inform the bridge planning and design process, and to be used for permitting purposes once a bridge design has been selected. This document presents a summary of the findings of the resources assessed within the potential footprint of disturbance (Project Review Area [PRA]; Figure 1).

2. Background

2.1 Project Description

The CDOT Region 2 Bridge Bundle Design Build Project consists of the replacement of a total of nineteen (19) structures, including two (2) Additionally Requested Elements (AREs) structures, bundled together as a single design-build project. These structures are rural bridges on essential highway corridors (U.S. Highway [US] 350, US 24, Colorado State Highway [CO] 239 and CO 9) in southeastern and central Colorado. These key corridors provide rural mobility, intra- and interstate commerce, movement of agricultural products and supplies, and access to tourist destinations.

Fourteen (14) structures in this design build project are jointly funded by the USDOT FHWA Competitive Highway Bridge Program grant and the Colorado Bridge Enterprise (Project No. 23558). The remaining five (5) structures (including the two ARE structures) are funded solely by the Colorado Bridge Enterprise (Project No. 23559). Bridge O-19-D is funded under Project No. 23559.

The bridges included in the 'Region 2 Bridge Bundle' were selected based on similarities in the bridge conditions, risk factors, site characteristics, and probable replacement type, with the goal of achieving economy of scale. Seventeen of the bridges being replaced are at least 80 years old. Five of the bridges are Load Restricted, limiting trucking routes through major sections of the US 24 and US 350 corridors. The bundle is comprised of nine timber bridges, four concrete box culverts, one corrugated metal pipe (CMP), four concrete I-beam bridges, and one I-beam bridge with corrugated metal deck.

Bridge O-19-D is located on US 350 at Mile Post (MP) 10.29, approximately 3.6 miles southwest of Model, Colorado. The bridge is a treated timber stringer (30 feet [ft] wide by 70.5 ft long) structure that crosses over an ephemeral wash (Luning Arroyo). The Project will replace this bridge with a similarly sized concrete and steel bridge or concrete box culvert. Prior to construction of the new structure, a detour will likely be constructed on the east side to accommodate traffic while

allowing bridge replacement activities to proceed. The area of disturbance will be restricted to the limits of the ROW and a temporary detour disturbance area. Once the bridge is complete and ready for use, any disturbed areas will be restored to original contours and reseeded.

2.2 Project Purpose and Need

The treated timber Bridge O-19-D southwest of Model, Colorado was built in 1937 on US 350 which is a key north-south corridor connecting residents and tourists from La Junta, Colorado and the Arkansas River Valley to Trinidad, Colorado and the Rocky Mountains. The structure is in poor condition, requiring frequent inspection and repair for issues such as the piles splitting (requiring banding). This bridge is well past its replacement life and is not up to current construction and safety standards and must be replaced to prevent potential failure.

3. Project Review Area

Since the final bridge design has not yet been selected, the limits of the 12.7-acre Project Review Area (PRA; see Figure 2) were defined to include all potential designs informed by discussions with the Project engineers and include considerations such as the location of the CDOT ROW, access permissions from adjacent land owners, the need for traffic control during construction, and design requirements to bring existing structures into alignment with current CDOT standards. Based on those discussions, the PRA for this bridge extends from the west side ROW edge to about 200 ft on the east side of the bridge (from centerline) to accommodate any potential design changes. The railroad line just outside of the western edge of the ROW restricts any potential use for construction easement. The PRA also extends for 2,000 ft north and south from the bridge along the road (US 350) within the CDOT ROW. The PRA is located entirely on privately-owned lands in Las Animas County, Colorado, southwest of Model, Colorado within Township 31S, Range 61W, Section 19 (Figure 1).

3.1 Land Use

Land use in the vicinity of the PRA predominantly consists of agriculture, open space, with a few residential properties to the north and south. All lands surrounding and including the PRA are privately owned.

3.2 Water

The waterway under the roadway bridge is an ephemeral wash known as the Luning Arroyo, which flows from the west to the east and under the bridge. The channel has well defined bed and bank, and is deep, eroded, and incised in places. Dense arid shrub and riparian vegetation line the top of the banks throughout much of the channel that is not shaded by the bridge. Flows from the Luning Arroyo travel east to the Purgatoire River, then northeast to the Arkansas River. The Arkansas River flows approximately east then southeast to the Mississippi River and south to the Gulf of Mexico.

3.3 Physical Features

The terrain surrounding the PRA (elevation: 5,675±5 ft) is comprised of the eastern plains of Colorado, including the Purgatoire River Valley and the distant Arkansas River Valley to the north. The foothills of the Front Range of the Rocky Mountains are located west of the PRA, and to the south and east is the Purgatoire River Valley.

Within the PRA, the bridge, roadway, and roadway shoulder are the dominant constructed features, while the natural features consist predominantly of the drainage channel with its associated arid and riparian shrublands, contained within the surrounding upland open grasslands.

3.4 Vegetation Community

The vegetation surrounding the PRA is primarily open grasslands, much of which is used for livestock grazing, with smaller areas of sparse residential development. The dominant vegetation is various upland grasses such as wheatgrasses and fescues, but with other scattered forbs and low shrubs. The vegetation close to the banks of the Luning Arroyo is a mix of arid and riparian shrubs, small trees, and grasses.

3.5 Wildlife Corridors

The statewide assessment of wildlife linkages (Southern Rockies Ecosystem Project 2005) mapped no wildlife linkage corridors within the vicinity of the PRA (Figure 3). No wildlife linkages are within 15 miles of the PRA. No roadkill has been recorded within or close to the PRA (OTIS 2020), though occasional movements individuals or small groups of mule deer (*Odocoileus hemionus*) or elk (*Cervus canadensis*) in the area are always possible.

4. Resource Analysis Methods

4.1 Desktop Analysis

A desktop analysis was conducted to identify potential resources of concern and collect information representative of the PRA from available publications and online resources. The desktop analysis also assessed Project location and associated land management to determine applicable environmental regulations to be considered for the Project.

The desktop analysis was conducted by gathering data from a variety of sources including: the National Wetland Inventory (NWI) wetlands mapping; Colorado Wetland Inventory; Federal Emergency Management Agency (FEMA) floodplain mapping; U.S. Fish and Wildlife Service's (USFWS) Information for Planning and Consultation (IPaC) and other publicly available documents on species reviews and rulings; USFWS critical habitat mapper; U.S. Department of Agriculture's National Resources Conservation Service soil mapping; U.S. Geological Survey StreamStats; Environmental Protection Agency's waters mapping; and aerial photography.

4.2 Species Screening Analysis

Special status species analyzed in this report include: 1) species listed by the USFWS under the Endangered Species Act (ESA) that have been identified by the USFWS Colorado Ecological

Service Field Office through the IPaC online query (Attachment A); 2) species listed by Colorado Park & Wildlife (CPW) as State Endangered or State Threatened; 3) species listed under the Bald and Golden Eagle Protection Act (BGEPA); and 4) species protected under the Migratory Bird Treaty Act (MBTA).

Screening analysis methods for determining species lists and habitat information includes resources mentioned above (e.g., IPaC), as well as CPW databases and publications related to any state-listed threatened or endangered species. Other resources on species-specific information includes a variety of sources such as USFWS literature and fact sheets, U.S. Forest Service literature and fact sheets, and published white literature. The Colorado Natural Heritage Program (CNHP) species presence database was queried for records of ESA- and state-listed threatened and endangered species within 2 miles of the bridge location.

Based on the special status species lists generated from the above sources, a screening analysis was performed to evaluate the potential for special status species or designated or proposed critical habitat to occur within the PRA. Criteria used to determine the potential of occurrence of each species included in this screening analysis are defined as follows:

Present: The species has been observed to occur in the PRA based on known records, the PRA is within the known range of the species, *and* habitat characteristics required by the species are known to be present.

Possible: The species has not been observed in the PRA based on known records, but the known, current distribution of the species includes the PRA *and* the required habitat characteristics of the species appear to be present in the PRA.

Unlikely: The known, current distribution of the species does not include the PRA, but the distribution of the species is close enough such that the PRA may be within the dispersal or foraging distance of the species. The habitat characteristics required by the species may be present in the PRA.

None: The PRA is outside of the known distribution of the species, *and/or* the habitat characteristics required by the species are not present.

The screening analysis also assessed the potential for impacts to sensitive species. Impacts to ESA-listed species were assessed per the criteria outlined in the Endangered Species Consultation Handbook (USFWS 1998, Section 3.5, pg 3-12):

- **No effect**: No impacts, positive or negative, to listed or proposed resources. Generally, this means no listed resources will be exposed to action and its environmental consequences.
- May affect, but not likely to adversely affect: All effects are beneficial, insignificant, or discountable. Insignificant effects relate to the size of the impact and include those effects that are undetectable, not measurable, or cannot be evaluated. Discountable effects are those extremely unlikely to occur.
- May affect, and is likely to adversely affect: Listed resources are likely to be exposed to the action or its environmental consequences and will respond in a negative manner to the exposure.

An Action Area, defined as "all areas to be affected directly or indirectly by the Federal action and not merely the immediate area involved in the action" (50 CFR § 402.02(d)) is typically required for a review of ESA-listed species. An Action Area was not created for this analysis, as the specific action and associated direct or indirect impacts have not yet been determined for the Project at this time. The PRA extends 30 ft upstream (west) and 200 downstream (east) along the drainage from the bridge (Figure 2). However, a larger Action Area may be needed to review ESA-listed species depending on the final design.

4.3 Field Survey

On August 25, 2020, Stanley biologists conducted a pedestrian survey of the 12.7-acre PRA. The pedestrian survey included delineations of any potential wetlands or other waters of the U.S. (WOTUS), and characterizations of the surrounding vegetation and wildlife habitat that could be potentially impacted by construction activities. General site observations were also recorded, such as the topography, the land use and condition within and adjacent to the PRA, and any wildlife observations.

Our project team conducted WOTUS and wetland delineations in accordance with U.S. Army Corps of Engineers (USACE) delineation guidance (USACE 2005, USACE and U.S. Environmental Protection Agency [EPA] 2008), regional supplemental manuals (USACE 2010), and ordinary highwater mark (OHWM) identification manuals (Curtis and Lichvar 2010). Although the definition of WOTUS has been in flux in recent years, Colorado remains under the jurisdictional interpretation of Section 404 of the Clean Water Act (CWA) established in *Rapanos v. United States* (Rapanos). The potential for WOTUS to occur within the PRA was therefore evaluated per the Rapanos guidance and associated documents. Additional details are provided in the Aquatic Resources Delineation Report. GPS locations of any resources were recorded using ESRI's Collector and Survey123 apps on an iPad connected to a sub-meter GPS antenna.

5. Resource Analysis Results

5.1 Special Status Species

Results from the IPaC query (Attachment A) and the CPW state-listed threatened and endangered species identified a total of **31** species for assessment (Table 1, Special Status Species Analysis Screening). Of the **31** species assessed, only one, the **burrowing owl** (*Athene cuniculalria*), was determined to have a Possible potential to occur. The remaining **30** special status species were determined to have no potential to occur. There is no designated or proposed critical habitat within the PRA. This first screening was to determine species within or near the PRA that have potential habitat or records of occurrence.

The USFWS office that services the PRA (the Colorado Ecological Services Field Office) has determined that impacts to the **least tern**, **piping plover**, **and whooping crane** only need to be considered for water-related activities/use in the North Platte, South Platte, and Laramie Basins in Nebraska. The PRA is not located in the North Platte, South Platte, or Laramie watersheds and is not anticipated to directly or indirectly impact watersheds.

Table 1. Special Status Species Screening Analysis

Species and Status ¹	Habitat and Range	Potential to Occur	Potential Effects
	Amph	ibians	
Boreal toad (Bufo boreas boreas) CO – E	Range: Rocky Mountains area, usually between 8,500 to 11,500 ft of elevation. Habitat: Mountain lakes, ponds, meadows, wetlands in subalpine forests.	Potential to Occur: None. No suitable habitat, no sub-alpine fir communities with wetlands or ponds.	No Effect. No habitat for species presence. Mitigation: None needed.
	Bir	rds	•
Burrowing owl (Athene cuniculalria) CO – T	Range: Western U.S. and Florida. In Colorado, primarily found in eastern third of the state but does breed in South Park District (Olson 2019), but also in the western desert lands. Habitat: Open, arid lands with scattered shrubs and animal burrows.	Potential to Occur: Possible. Open grasslands or arid lands are present, though no animal burrows observed in the PRA. However, nesting burrows could exist within 1,320 ft of the PRA, the recommended human encroachment buffer during the nesting season of March 15 to August 31 (CDOW 2020a).	May Effect. No nests or animal burrows present within or adjacent to the PRA, but surveys may be required during nesting season (Mar 15 to Oct 31) within 1,320 ft of the PRA. Mitigation. If nesting pairs are identified, coordination with CPW may be required, or avoid construction during nesting season (Mar 15 to Oct 31). Consultation with CPW may be required if impacts to habitat occur.
Least tern (Sterna antillarum) ESA – E CO – E	Range: In southeastern Colorado, in the La Junta-Lamar area. Habitat: Sandy or pebbly beaches around lakes and reservoirs, or sandbars in river channels.	Potential to Occur: None. Outside of range, no large beaches or sandbars.	No Effect. The species does not have any potential to occur within the PRA and the Project does not occur within any watersheds of concern (see top of Section 5.1). Mitigation. None needed.
Lesser prairie- chicken (Tympanuchus pallidicinctus)	Range: In extreme southeastern Colorado. Habitat: Large, sandy grasslands with abundant grasses, sandsage, and yucca.	Potential to Occur: None. Outside of range, no large, suitable grasslands.	No Effect. No habitat for species presence. Mitigation. None needed.

Species and Status ¹	Habitat and Range	Potential to Occur	Potential Effects
Mexican spotted owl (Strix occidentalis lucida) ESA – T	Range: Front Range of central Colorado, elsewhere in western US. Habitat: Steep, rocky canyons, mature mixed conifer woodland close to riparian zones. Elevation: 4,100 to 9,000 ft.	Potential to Occur: None. No mature mixed conifer woodlands, and no steep, rocky canyons.	No Effect. No habitat for species presence. Mitigation: None needed.
CO – T Piping plover (Charadrius melodus circumcinctus) ESA – T CO – T	Range: In eastern Colorado, in the Arkansas and South Platte River drainages. Habitat: Sandy beaches around lakes and reservoirs, sandbars in river channels, or sandy wet pastures.	Potential to Occur: None. Outside of range, no large, suitable sandy beaches or sandbars.	No Effect. The species does not have any potential to occur within the PRA and the Project does not occur within any watersheds of concern (see top of Section 5.1). Mitigation. None needed.
Plains sharp- tailed grouse (Tympanuchus phasianellus jamesii)	Range: In extreme northeastern Colorado, mostly in Weld County. Habitat: Medium to tall grasslands, almost exclusively in Conservation Reserve Program grasslands.	Potential to Occur: None. Outside of range, no large, suitable grasslands.	No Effect. No habitat for species presence. Mitigation. None needed.
CO – E Southwestern willow flycatcher (Empidonax traillii extimus) ESA – E CO - E	Range: In southcentral and southwestern Colorado, in Alamosa area, usually below 8,500 ft. Habitat: Dense riparian habitats with saturated soils, standing water or nearby streams.	Potential to Occur: None. No perennial water or saturated soils, and not known to be in this part of Colorado.	No Effect. No habitat for species presence. Mitigation. None needed.
Whooping crane (Grus americana) ESA – E CO – E	Range: Along coastal areas of the Great Lakes, Gulf Coast, and Arctic Coast. In Colorado, species occurs rarely as migrants during the spring and fall in eastern Colorado. Habitat: Mudflats and bulrush marshes around reservoirs and agricultural areas.	Potential to Occur: None. No mudflats or saltmarshes, and no records in Colorado for the last 10 years.	No Effect. The species does not have any potential to occur within the PRA and the Project does not occur within any watersheds of concern (see top of Section 5.1).
	 		Mitigation. None needed.

12

Species and Status ¹	Habitat and Range	Potential to Occur	Potential Effects
Arkansas darter (Etheostoma cragini) CO – T	Range: Found in the Upper Arkansas, Fountain Creek, Horse Creek, Upper Arkansas at John Martin, Big Sandy Creek, Rush Creek, Black Squirrel Creek and Chico Creek drainages. Habitat: Found in shallow, clear, sandy streams with spring-fed pools an abundant rooted aquatic vegetation. Can occur in large, deep pools during late summer low-water periods when streams may become intermittent.	Potential to Occur: None. The PRA is located outside of the species' known range, no perennial flowing water.	No Effect. No habitat for species presence. Mitigation. None needed.
Bonytail (Gila elegans) ESA – E CO – E	Range: Extirpated from historic range (USFWS 2002). Historically occurred in the Colorado River system, including the Gila, Salt, Yampa, Green, Colorado and Gunnison rivers (CPW 2020, AGFD 2020). No reproducing populations are known in the wild.	Potential to Occur: None. The PRA does not occur within the species' historic range and the species has been extirpated from its historic range.	No Effect. No habitat for species presence. Mitigation. None needed.
	Habitat: Historically found in warm-water reaches of larger rivers (USFWS 2002). Recorded using the main stream portions of midsized to large rivers, usually over mud and rocks. (AGFD 2020). Observed spawning over rocky shoals and shorelines (USFWS 2002).		
Brassy minnow (Hybognathus hankinsoni)	Range: In Colorado, found in the Lower South Platte River Basin and in Colorado River backwaters (CPW 2016b).	Potential to Occur: None. No perennial flowing water.	No Effect. No habitat for species presence.
CO – T	Habitat: Occurs in a variety of environmental conditions, including stream channels (particularly pools), backwaters, and beaver ponds with continuous connectivity to other waters (CPW 2016b). Suitable habitat includes cool, clear water, fluctuating plains steams, and streams with abundant aquatic vegetation and submergent vegetation, (CPW 2016b, Wooding 1985). The species prefers clear, slow streams but have been collected in larger rivers with higher turbidity, and occasionally in lakes (MFWP 2020).		Mitigation. None needed.
Colorado pikeminnow (<i>Ptychocheilus</i> <i>lucius</i>) ESA – E CO – T	Range: Current range restricted to the Green, Yampa, White, Gunnison, and Colorado Rivers (AGFD 2002a, CPW 2020). Habitat: Occurs in swift flowing muddy rivers with quiet, warm backwater.	Potential to Occur: None. The PRA occurs outside of the species' known range and no perennial flowing water.	No Effect. No habitat for species presence. Mitigation. None needed.

Species and Status ¹	Habitat and Range	Potential to Occur	Potential Effects
Common shiner	Range: Current known range in Colorado includes northern	Potential to Occur: None.	No Effect.
(Luxilus cornutus)	Colorado along the South Platte River from Denver and Ovid (Woodling 1985; Fuller 2004).	The PRA occurs outside of the species' known range and no perennial flowing water.	No habitat for species presence.
corruitis	(1700dining 1700), 1 difer 2001).	known range and no perenniar nowing water.	Mitigation. None needed.
CO – T	Habitat: Occurs in moderate gradient streams with cool, clear water, gravel bottoms and shaded by brush or trees (Woodling 1985)		
Greenback	Range: Historic range includes all mountain and foothill habitats	Potential to Occur: None.	No Effect.
cutthroat trout	of the South Platte and Arkansas river drainage systems. Currently	No perennial flowing water.	No habitat for species presence.
(Oncorhynchus	only found in Bear Creek on Pikes Peak in the Arkansas River		
clarki stomias)	drainage (USFWS 2014). Reintroductions have started in a high elevation lake west of Fort Collins.		Mitigation. None needed.
ESA - T			
CO – T	Habitat: Occurs in cold, clear, gravely headwater streams and		
	mountain lakes which provide an abundant food supply of insects (CPW 2020).		
Humpback chub	Range: In Colorado, species in currently found in deep, canyon-	Potential to Occur: None.	No Effect.
(Gila cypha)	bound portions of the Colorado River in Black Rocks and in the Yampa River at Dinosaur National Monument (AGFD 2001,	The PRA occurs outside of the species' known range and no perennial flowing water.	No habitat for species presence.
ESA – E	CPW 2020).	known range and no perenniar nowing water.	Mitigation. None needed.
CO – T			
	Habitat: Occurs in deep, fast-moving, turbid waters often		
	associated with large boulders and steep cliffs (CPW 2020).		
Lake chub	Range: In Colorado, the species has been recorded in the Platte	Potential to Occur: None.	No Effect.
(Couesius	River drainage west of Boulder and in South St. Vrain Creek	The PRA occurs outside of the species'	No habitat for species presence.
plumbeus)	(Stasiak 2006a) but is largely extirpated from Colorado (Wooding 1985).	current known range and no perennial flowing water.	Mitigation. None needed.
CO - E	1705).	nowing water.	Witigation. None needed.
	Habitat: Most commonly found in cool, shallow waters, but can		
	occur in a wide variety of environments (Becker 1983, Stasiak		
	2006a). Also found in clear water and gravel bottoms of glacial		
	scour lakes, and occasionally in turbid streams (Stasiak 2006a).		
	They more commonly inhabit lakes in the southern portion of their		
	range (Becker 1983).		

Species and Status ¹	Habitat and Range	Potential to Occur	Potential Effects
Northern redbelly dace (Phoxinus eos)	Range: In Colorado, extant populations occur in tributaries to the upper Platte River drainage system (Garber Creek, Jackson Creek, Plum Creek) (Stasiak 2006b).	Potential to Occur: None. The PRA occurs outside of the species' known range and no perennial flowing water.	No Effect. No habitat for species presence. Mitigation. None needed.
CO - E	Habitat: Occurs in sluggish, spring-fed streams with a lot of vegetation and woody debris (Stasiak 2006b; Wooding 1985). Species requires a constant supply of cool, spring water with sufficient oxygen. Habitat typically includes cover in the form of undercut banks, heavy vegetation, or brushy debris (Stasiak 2006b).		
Plains minnow (Hybognathus placitus)	Range: In Colorado, the species has been recorded on the South Platte River (Washington and Yuma Counties) and Arkansas River (Kiowa County) (Wooding 1985).	Potential to Occur: None. The PRA occurs outside of the species' known range and no perennial flowing water.	No Effect. No habitat for species presence. Mitigation. None needed.
CO – E	Habitat: Inhabits channels of shallow, fluctuating streams with shifting sand substrates (Rees et al 2005). Found in both clear and turbid streams (Rees et al 2005).		- Angelone I one neede
Razorback sucker (<i>Xyrauchen texanus</i>)	Range: In Colorado, species' current distribution is limited to the Yampa, Colorado and Gunnison rivers.	Potential to Occur: None. The PRA occurs outside of the species' known range and no perennial flowing water.	No Effect. No habitat for species presence.
ESA – E CO – E	Habitat: Found in a variety of habitats from deep, clear to turbid waters of large rivers and some reservoirs over mud, sand or gravel (AGFD 2002b, CPW 2020).		Mitigation. None needed.
Rio Grande sucker (Catostomus	Range: In Colorado, the species is found only in Hot Creek and McIntyre Springs in Conejos County (Rees and Miller 2005, Wooding 1985).	Potential to Occur: None. The PRA occurs outside of the species' known range and no perennial flowing water.	No Effect. No habitat for species presence. Mitigation, None proded
plebeius) CO – E	Habitat: An obligate riverine species found in areas near rapidly flowing water in pools, riffles, and glides (Rees and Miller 2005). The species is associated with low gradient habitats with cobble and small boulder substrate (Swift-White et al 1999).		Mitigation. None needed.

Species and Status ¹	Habitat and Range	Potential to Occur	Potential Effects
Southern redbelly dace (Phoxinus erythrogaster) CO – E	Range: In Colorado, the species is found in the headwaters of the Arkansas River near Pueblo and Canon City (Stasiak 2007, Wooding 1985). Habitat: Occurs in sluggish headwaters and upland creeks (usually spring-fed) with vegetation and woody debris (Stasiak 2007). Suitable habitat include clear creeks with abundant riparian vegetation and algal growths covering a stream substrate of deep silt deposits (Wooding 1985).	Potential to Occur: None. The PRA occurs outside of the species' known range and no perennial flowing water.	No Effect. No habitat for species presence. Mitigation. None needed.
Suckermouth minnow (Phenacobius mirabilis) CO – E	Range: In Colorado, the species is limited to the eastern plains, in portions of the mainstem and lower mainstem South Platte (Logan, Sedgewick, Washington, Weld, and Yuma Counties) and some tributaries of the Arkansas Rivers (Prowers County) (Wooding 1985). Habitat: Occurs in riffle areas of warm prairie streams of all sizes with low to moderate currents and year-round flow (Wooding 1985).	Potential to Occur: None. The PRA occurs outside of the species' known range and no perennial flowing water.	No Effect. No habitat for species presence. Mitigation. None needed.
	Mami	mals	
Black-footed ferret (Mustela nigripes) ESA – E CO – E	Range: Historically known only in eastern Colorado, experimental populations have been reintroduced in eastern Colorado since 2001. Habitat: Grasslands and shrublands that support prairie dog populations.	Potential to Occur: None. No experimental populations close to Project, and no large prairie dog populations.	No Effect. No habitat for species presence. Mitigation. None needed.
Gray wolf (Canis lupus)	Range: Historically know in wildlands of Colorado but have been extirpated for some time.	Potential to Occur: None. Currently extirpated from Colorado.	No Effect. No species presence.
ESA – E CO – E	Habitat: Variety of wild habitats where herds of large game and abundant small game animals exist.		Mitigation. None needed.
Grizzly bear (Ursus arctos)	Range: Historically know in wildlands of Colorado but have been likely extirpated for some time.	Potential to Occur: None. Currently believed to be extirpated from Colorado.	No Effect. No species presence.
ESA – T CO – E	Habitat: Variety of wild habitats in foothills and mountains.		Mitigation. None needed.

Species and Status ¹	Habitat and Range	Potential to Occur	Potential Effects
Kit fox	Range: Western Colorado in arid shrublands from Montrose to	Potential to Occur: None.	No Effect.
(Vulpes macrotis)	Grand Junction.	No suitable shrublands, and no populations in the area.	No species presence.
CO – E	Habitat: Semi-desert shrublands of saltbush, shadscale, and greasewood.		Mitigation. None needed.
Canada Lynx	Range: Historically known from the mountainous regions, but	Potential to Occur: None.	No Effect.
(Lynx	likely disappeared from Colorado by the mid-1970s. Reintroduced	The habitat at the PRA is open grasslands	No habitat for species presence.
canadensis)	in 1999 to the San Juan Mountains in southwestern Colorado.	and is not suitable.	
			Mitigation. None needed.
ESA - T	Habitat: Dense, subalpine forest and mountain streams where		
CO – E	ever abundant snowshoe hare populations are found.		
Preble's meadow	Range: Within stream and river systems along the Front Range in	Potential to Occur: None.	No Effect.
jumping mouse	Colorado, generally below 7,600 ft.	No surrounding streams or other perennial	No habitat for species presence.
(Zapus hudsonius		water.	3500 00 37
preblei)	Habitat: Well-developed riparian or wetland shrub vegetation		Mitigation. None needed.
ESA – T	with undisturbed adjacent diverse grasslands.		
CO – T			
River otter	Range: Populations restored in the 1970s within stream systems	Potential to Occur: None.	No Effect.
(Lontra	in western Colorado, with some scattered populations in the	No forested riparian habitats and no	No habitat for species presence.
canadensis)	northeast.	perennial flowing water.	Two material for species presence.
canaaciisis)	normeast.	perennar nowing water.	Mitigation. None needed.
CO – T	Habitat: Healthy forested riparian habitats, with some		Transportation Transportation
	overhanging banks along long reaches, and/or beaver ponds within		
	4 th order or greater stream systems.		
Wolverine	Range: Historically known from the mountainous regions of	Potential to Occur: None.	No Effect.
(Gulo gulo)	North America, but likely disappeared from Colorado by 1919. A	No high alpine forest habitats, no suitable	No habitat for species presence.
	few transient reports since 2009, but unlikely to be any permanent	habitat.	
CO – E	populations in Colorado.		Mitigation. None needed.
	Habitat: High alpine forests and tundra where snow persists in		
	places throughout most or all of the year.		

Source: Colorado Parks and Wildlife (2020b) unless otherwise noted. ¹Status:

ESA – E = Federally endangered under the Endangered Species Act

ESA – T = Federally threatened under the Endangered Species Act CO – E = State of Colorado endangered according to CPW

CO - T = State of Colorado threatened according to CPW

5.2 MBTA Species

Migratory Bird Treaty Act (MBTA) species have a low potential to be nesting within 300 ft of the Project, as the area surrounding the Project contains only open, disturbed grasslands; however, care should be taken to ensure no species are nesting under the structure (evidenced by mud nests, stick nests, etc.). The standard specifications in CDOT Section 240 Protection of Migratory Birds During Structure Work must be followed to ensure that take of migratory birds does not occur. No disturbance activities may be conducted during the MBTA nesting season (April 1 to August 31)¹ unless the following steps are taken (per CDOT Section 240.02):

- (1) The Contractor shall remove existing nests prior to April 1. If the Contract is not awarded prior to April 1 and CDOT has removed existing nests, then the monitoring of nest building shall become the Contractor's responsibility upon the Notice to Proceed.
- (2) During the time that the birds are trying to build or occupy their nests, between April 1 and August 31, the Contractor shall monitor the structures at least once every three days for any nesting activity.
- (3) If birds have started to build any nests, the nests shall be removed before they are completed. Water shall not be used to remove the nests if nests are located within 50 ft of any surface waters.
- (4) Installation of netting may be used to prevent nest building. The netting shall be monitored and repaired or replaced as needed. Netting shall consist of a mesh with openings that are ³4 inch by ³4 inch or less.

5.3 BGEPA Species

The screening analysis determined that both species protected under the Bald and Golden Eagle Protection Act (BGEPA) have some potential to occur within the PRA. The basis of determination of each species' potential to occur within the PRA is provided in Table 2.

Table 2. Potential for Occurrence of BGEPA* Species within the PRA

Species	Known Habitat Preferences	Distribution and Occurrence Records	Potential to Occur in the PRA
Bald Eagle	Inhabits coastal areas, estuaries,	Restricted to North America, mainly	Unlikely. The PRA is
(Haliaeetus	and inland waters with	in Canada and the U.S. In Colorado,	within the species'
leucocephalus)	unimpeded horizontal and	bald eagles are found throughout	geographic range but
	vertical aspects for catching	much of the state during both the	does not contain suitable
	prey. Found in habitats with	summer and winter. They can often	habitat, as the PRA does
	open canopy and easy-to-access	be seen near large reservoirs and	not have large, mature
	mature, large trees for perching	along major rivers (South Platte,	trees or a perennial
	and nesting (CPW 2016a). The	Arkansas, Rio Grande, Yampa,	water source. Only
	species typically prefers trees	Colorado) (CPW 2020). The species	transient individuals are
	within 1 mile of open water with	has been recorded breeding in many	likely to pass over the
	fish (CPW 2016a).	counties in Colorado, including in	PRA. No known
		Park County where the PRA is	sightings within 1 mile
		located (CPW 2016a).	(eBird 2020).

¹ Although the Project is located at a high elevation that may result in a shorter nesting season, a change in the official MBTA nesting season would require approval of specific dates from a CDOT biologist (pers comm J. Peterson, Oct 14, 2020).

Species	Known Habitat Preferences	Distribution and Occurrence Records	Potential to Occur in the PRA
Golden Eagle	Occupies a wide variety of plant	In North America, the species is	Possible . The PRA is
(Aquila	communities, including tundra,	found from Canada south to central	within the species'
chrysaetos)	alpine meadows, coniferous	Mexico (Tesky 1994). Within	geographic range and
	forests, high- and mid-elevation	Colorado, golden eagles can be	contains possible
	pine forest, piñon-juniper	found year-round (CPW 2016a).	suitable habitat, but
	woodlands, sagebrush and other		lacks tall trees, cliffs or
	shrub habitats, grassland, and		other such structural
	agricultural habitats (CPW 2020,		elements for nesting.
	Tesky 1994). Species is known		Foraging or transient
	to construct its nest in areas with		individuals are likely to
	little to no human activity, in tall		only pass over the PRA.
	trees, cliffs, canyons, or rock		No known sightings
	ledges, near open areas where		within 1 mile (eBird
	they forage for prey (Corman		2020).
	and Wise-Gervais 2005). Golden		
	eagles are known to forage		
	within 4.4 miles of the nest		
	(Tesky 1994), generally in open		
	habitats where prey is available		
	(Kochert et al 2002).		

^{*}Bald and Golden Eagle Protection Act

5.4 Wildlife

No large game animal movement routes through or close to the PRA have been identified (Figure 3). There are no records by CDOT maintenance crews of any animal strikes (roadkill) within the PRA since 2005 (Figure 3), suggesting that large animals do not cross near this part of the roadway at a significant frequency.

All box culverts and bridges could be potential roosting sites for many common bat species as well as for bat species of concern such as Townsend's big-eared bat (*Corynorhinus townsendii*) or the fringed myotis (*Myotis thysanodes*). Removal of these types of structures requires prior inspection by an approved biologist to determine bat presence (See Attachment B: Preliminary Bat Assessment Guidelines for Bridges/Structures).

As the ephemeral drainage, Luning Arroyo, crossed by Bridge O-19-D, does not have natural perennial surface flows that could maintain any fisheries, therefore no fisheries concerns exist for this location. Any flows are seasonal or storm event flows only.

Since the Project is a bridge replacement project that will not influence the amount of road use along US 350 after construction has been completed, the Project is not anticipated to affect terrestrial animal use of the PRA or movements in the vicinity of the PRA upon completion of the Project.

5.5 Floodplain

The FEMA Flood Map Service Center is a public source for flood hazard information produced in support of the National Flood Insurance Program. This mapping tool provides information on whether a project is being proposed within a floodplain, which has permitting implications if the project is within a 100-yr floodplain.

The FEMA Flood Insurance Rate Map (FIRM) has mapped the entirety of the PRA as occurring within an Area of Minimal Flood Hazard (Zone X; see Figure 4). The bridge and road rebuild will be designed to meet CDOT construction standards. Because the Project is not within the 100-year floodplain and the Project is not expected to alter any Special Flood Hazard Areas, the Project will not require floodplain permitting. The hydraulics of the watershed are currently being assessed and further details regarding flood design capacity will be provided in the Bridge Bundle Preliminary Hydraulics Report.

5.6 Potential Waters of the U.S.

Section 404 of the CWA regulates the discharge of dredged or fill material into WOTUS and is administered by the USACE and EPA. The Project Impact Area (PIA; see Appendix A of the Aquatic Resources Delineation Report) was surveyed for any potential wetlands or non-wetland WOTUS on August 25, 2020. All potential features were fully investigated and delineated if found to either satisfy all three parameters as defined by the USACE to be a wetland; or presented an ordinary highwater mark (OHWM)² indicating a potentially jurisdictional WOTUS, which is typically completed within 1-3 months of permit submittal. Consultation with the USACE will be needed to confirm the delineation and jurisdictional extent of WOTUS. Details and a mapping of the full delineation can be found in the Aquatic Resources Delineation Report.

Impacts to these resources would need to be approved or permitted by the USACE. Depending on the level of impacts, the Project would likely require permitting under the Nationwide Permit (NWP) program. The NWP program is available for projects with relatively minor impacts (the exact nature of the impacts and acreage thresholds depend on the applicable NWP), while Individual Permits (IPs) are required for projects with larger impacts and can involve a lengthy permitting process.

Areas with potential WOTUS or wetland features located within the PRA but outside of the anticipated PIA (per communications with the Project engineers) were to be outlined as Avoidance Areas. In the event the proposed Project footprint was extended out of the PIA and into any such Avoidance Areas, these areas would require a formal delineation by a qualified specialist prior to any Project activities. However, no Avoidance Areas were observed within the larger PRA.

5.6.1 Wetlands

During the survey, no wetlands were observed within the more restrictive PIA (and none within the larger PRA, see Figure 4 showing NWI mapping).

5.6.2 Non-wetland Waters

During the survey, one feature with an OHWM was observed during the survey within the PIA (Figure 5). The primary water feature in the area is the ephemeral drainage, the Luning Arroyo (0.1 acres and 245 linear ft). Specific details are provided in the Aquatic Resources Delineation Report.

5.7 Stormwater

Stormwater Discharges for Construction Activities

² As defined in RGL-05-05.

The Colorado Department of Public Health and Environment (CDPHE) manages stormwater discharges through the Colorado Discharge Permit System, under Section 402 of the Clean Water Act and the Colorado Water Quality Control Act, (25-8-101 et seq., CRS, 1973 as amended). Runoff from construction activities that goes into or adjacent to any surface water in the state are regulated based on the area of land disturbance.

Disturbances (including construction activity, borrow or fill sites within ½ mile of a construction site, and dedicated asphalt or concrete batch plants and masonry mixing stations) that are less than 1 acre do not require any coverage. Disturbances exceeding 1 acre require authorization under CDPHE, either through a General Permit or an Individual Permit. Activities qualifying for a general permit include the following criteria:

- Construction sites that will disturb one acre or more; or
- Construction sites that are part of a common plan of development or sale; or
- Stormwater discharges that are designated by the division as needing a stormwater permit because the discharge:
 - o Contributes to a violation of a water quality standard; or
 - o is a significant contributor of pollutants to state waters.

Applicants must apply for a General Permit that includes a Stormwater Management Plan (SWMP) in accordance with Part 1.C of the CDPS General Permit, at least 10 days prior to commencing Project activities. If activities are not covered under the scope of the General Permit, an Individual Permit will be required through the CDPHE.

5.8 Hazardous Waste

An initial site assessment (ISA) was conducted for the potential for hazardous waste materials to occur within or near the PRA (Attachment C). The ISA determined that both the railroad and the aboveground storage tanks on the adjacent properties have the potential to have contaminated the surrounding soil. Metals and petroleum products would be potential contaminants of concern.

5.9 Cultural Resources

The review of archaeological, historic, and paleontological resources is being conducted by CDOT and will be prepared under separated cover.

Discussion/Recommendations

6.1 Potential Impacts

The degree of potential impacts will be dictated by the exact approach of the design-builder. However, the range of potential impact could include: temporary disruption of the ephemeral drainage, the Luning Arroyo, surrounding the bridge location; some temporary loss of vegetation and habitat area in the surrounding area during constructions; and some minor permanent loss of vegetation and general habitat immediately surrounding placement of new bridge abutments/wing

walls and possibly other bridge or culvert elements. During construction, local wildlife may be temporarily disturbed by noise and movement of the equipment.

Depending on the final design and construction plans with their corresponding impacts, various permits would likely be needed and could include a Section 404 permit from the USACE, consultation with the CPW, 401 certification, and various stormwater (SWPPP) and construction permits.

6.2 Avoidance and Mitigation Measures

As a part of the design process, since this work is in an environmentally sensitive area, proof of avoidance or minimization efforts will need to be shown to the regulatory agencies as a part of the permit process. As a result, mitigation measures will need to be developed and implemented by the design-build team and approved by the applicable agencies. These mitigation measures may include items such as construction BMPs (stormwater silt fencing, construction procedures, etc.), wildlife mitigation (such as adjustment of construction to avoid breeding seasons), floodplain mitigation, and cultural/historical mitigation.

6.2.1 MBTA

In order to avoid violating the Migratory Bird Treaty Act of 1918, all vegetation and/or nest removal timing and procedures must be conducted outside of the breeding season (April 1-August 31) unless the required steps outlined in CDOT Section 240 Protection of Migratory Birds During Structure Work are met. If any trees or shrubs are to be removed or work on/under bridges is to be completed between April 1 and August 31, a survey must be completed for active nests. If an active nest(s) is found no work may be done within 50 ft of the nest(s) until the nest(s) becomes inactive. To avoid the survey requirement, it is recommended that vegetation removal occurs after August 31 and before April 1.

6.2.2 Wildlife

There is some potential for bat species to roost within the bridge or the vicinity of the bridge. Per CDOT guidance, removal of the structure requires prior inspection by an approved biologist to determine bat presence (Attachment B). If evidence of previous bat roosting is observed but no current roosting individuals are present, then installation of roosting preventative measures, such as the use of approved netting, is advised prior to bridge work. If active bat roosting is observed during inspection, then coordination with CDOT Wildlife Biologist is required prior to any further bridge work.

Once a final design is selected and anticipated impacts are known, the ESA-listed species should be reassessed for their potential to occur within an Action Area, meaning "all areas to be affected directly or indirectly by the Federal action and not merely the immediate area involved in the action" (50 CFR § 402.02(d)). In the event the project has the potential to impact a listed species, consultation with CPW may be required. As part of the consultation process, species-specific surveys may be required to determine presence/absence.

6.2.3 Shortgrass Prairie Initiative

As a CDOT project, the Project must comply with the Shortgrass Prairie Initiative (SGPI), a Memorandum of Agreement between CDOT, FHWA, USFWS, state natural resource agencies, and The Nature Conservancy to mitigate environmental impacts to the Central Shortgrass Prairie

from improvements on the existing transportation corridor network and existing bridges in eastern Colorado.

The 6.2 acres of temporary impacts for Bridge O-19-D were estimated based on current preliminary design and the Potential Impact Area (see Section 6.2); however, the final design would likely be different and will be updated when that design is completed. No significant permanent impacts to shortgrass prairie are anticipated with the Project as the bridge structure will be replaced with a similarly sized structure, but some temporary impacts are anticipated. Temporary impacts to areas outside of the CDOT ROW include temporary installation of the shoofly traffic detour and any construction equipment movement outside the ROW for either the bridge construction or shoofly installation.

For mitigation:

- No in-stream work may occur March 1 to July 1
- No pesticide or herbicide may be used June 1 to September 31

6.2.4 Hazardous Materials

The investigation has identified recognized environmental conditions that could impact the PRA, and additional sampling is recommended to address the identified conditions. Prior to any underground digging or soil disturbance, a utility locate should be called to prevent damage to any existing utilities in the project area.

7. References

Arizona Game and Fish Department. 2001. Humpback Chub (Gila cypha). Unpublished abstract compiled and edited by the Heritage Data Management System, Arizona Game and Fish Department, Phoenix, Arizona. 6 pp. 2002a. Colorado Pikeminnow (Ptychocheilus lucius). Unpublished abstract compiled and edited by the Heritage Data Management System, Arizona Game and Fish Department, Phoenix, Arizona. 9 pp. 2002b. Razorback Sucker (Xyrauchen texanus). Unpublished abstract compiled and edited by the Heritage Data Management System, Arizona Game and Fish Department, Phoenix, Arizona. 6 pp. . 2020. Bonytail (Gila elegans). Unpublished abstract compiled and edited by the Heritage Data Management System, Arizona Game and Fish Department, Phoenix, Arizona. 7 pp. Bestegen, K., K. Fausch, S. Riley. 1991. Rediscovery of a relict southern population of Lake Chub, Couesius plumbeus, in Colorado. *The Southwestern Naturalist*, 31/1: 125-127. Colorado Parks and Wildlife. 2016a. Bald Eagle: Assessing Habitat Quality for Priority Wildlife Species in Colorado Wetlands. . 2016b. Brassy Minnow: Assessing Habitat Quality for Priority Wildlife Species in Colorado Wetlands. . 2020a. Recommended Buffer Zones and Seasonal Restrictions for Colorado Raptors (2020). Revised 2020. 2020b. Species Abstracts. Unpublished abstract compiled and edited by Colorado Parks Wildlife. Accessed September https://cpw.state.co.us/learn/Pages/SpeciesProfiles.aspx Corman, T.E., and Cathryn Wise-Gervais. 2005. Arizona Breeding Bird Atlas. Albuquerque, New Mexico: University of New Mexico Press. Curtis, K.E. and R.W. Lichvar. 2010. Updated Datasheet for the Identification of the Ordinary High Water Mark (OHWM) in the Arid West Region of the Western United States. ERDC/CRREL TN-10-1. Hanover, NH: U.S. Army Engineer Research and Development Center, Cold Regions Research and Engineering Laboratory. eBird. 2020. eBird: An Online Database of Bird Distribution and Abundance [Web Application].

Desktop for Sensitive Biological Resources

Database.

Species

Fuller, P. 2004. Luxilus cornutus (Mitchill, 1817): U.S. Geological Survey, Nonindigenous Aquatic

FL.

Revised

August

eBird. Ithaca, New York: Cornell Lab of Ornithology. www.ebird.org.

Gainesville,

https://nas.er.usgs.gov/queries/FactSheet.aspx?SpeciesID=563.

5,

2004.

- Montana Fish, Wildlife and Parks. 2020. Brassy Minnow *Hybognathus hankinsoni*. Montana Field Guide. Montana Natural Heritage Program and Montana Fish, Wildlife and Parks.
- Olson, Steve. 2019. Endangered, Threatened, Proposed, and Regional Forester's Sensitive Species in the Rocky Mountain Region (R2): What's Important for the Pike and San Isabel National Forests and the Cimarron and Comanche National Grasslands (PSICC). April 30, 2019.
- OTIS. 2020. CDOT Online Transportation Information System [Online database map]. Accessed November 3, 2020. https://dtdapps.coloradodot.info/MapViewext/
- Rees, D.E., R.J. Carr, and W.J. Miller. 2005. Plains Minnow (*Hybognathus placitus*): a technical conservation assessment. USDA Forest Service, Rocky Mountain Region. May 17, 2005.
- Rees, D.E. and W.J. Miller. 2005. Rio Grande Sucker (*Catostomus plebeius*): a technical conservation assessment. USDA Forest Service, Rocky Mountain Region. May 16, 2005.
- Southern Rockies Ecosystem Project. 2005. Linking Colorado's Landscapes: A Statewide Assessment of Wildlife Linkages Phase I Report. Denver, Colorado: March 2005.
- Stasiak, R. 2006a. Lake Chub (*Couesius plumbeus*): a technical conservation assessment. USDA Forest Service, Rocky Mountain Region. May 4, 2006.
- _____. 2006b. Northern Redbelly Dace (*Phoxinus eos*): a technical conservation assessment. USDA Forest Service, Rocky Mountain Region. February 10, 2006.
- _____. 2007. Southern Redbelly Dace (*Phoxinus erythrogaster*): a technical conservation assessment. USDA Forest Service, Rocky Mountain Region. January 11, 2007.
- Swift-Miller, S.M., B.M. Johnson, R.T. Muth, and D. Langlois. 1999. Distribution, abundance, and habitat use of Rio Grande sucker (*Catostomus plebeius*) in Hot Creek, Colorado. The Southwestern Naturalist 44(1):42-48.
- U.S. Army Corps of Engineers. 2005. Regulatory Guidance Letter: Ordinary High Water Mark Identification. RGL-05-05. December 7, 2005.
- 2010. Regional Supplement to the Corps of Engineers Wetland Delineation Manual: Great Plains Region (Version 2.0), e d. J. S. Wakeley, R. W. Lichvar, and C. V. Noble. ERDC/EL TR-10-1. Vicksburg, MS: U.S. Army Engineer Research and Development Center.
- ______. 2017. 2017 Regional Conditions to Nationwide Permits in the State of Colorado. U.S. Army Corps of Engineers, Albuquerque District, Omaha District, and Sacramento District. January 11, 2017.
- U.S. Army Corps of Engineers and U.S. Environmental Protection Agency. 2008. Clean Water Act Jurisdiction Following the U.S. Supreme Court's Decision in <u>Rapanos v. United States</u> & <u>Carabell v. United States</u>. December 02, 2008.
- U.S. Fish and Wildlife Service. 1998. Endangered Species Act Consultation Handbook. Procedures for Conducting Section 7 Consultations and Conferences. U.S. Fish and Wildlife Service and National Marine Fisheries Service. March.

•	2002. Bonytail (<i>Gila elegans</i>) Recovery Goals: amendment and supplement to the Bonytail Chub Recovery Plan. U.S. Fish and Wildlife Service, Mountain-Prairie Region (6), Denver, Colorado.
·	2014. Greenback Cutthroat Trout Genetics and Meristics Studies Facilitated Expert Panel Workshop. <i>Prepared by AMEC Environment and Infrastructure</i> . Golden, Colorado: May 12, 2014.

Woodling, John. 1985. Colorado's Little Fish: A Guide to the Minnows and Other Lesser Known Fishes in the State of Colorado. Colorado Division of Wildlife: Denver, Colorado.

List of Preparers

Trent Toler, Senior Scientist Stanley Consultants, Inc. 6975 Union Park Ave., Ste 300 Cottonwood Heights, Utah 84047 Main: (801) 559-4612 TolerTrent@stanleygroup.com

Claire Phillips, Environmental Scientist Stanley Consultants, Inc. 8000 South Chester St., Ste. 500 Centennial, Colorado 80112 Main: (303) 799-5091 PhillipsClaire@stanleygroup.com

Rick Black, Principal Ecologist Stanley Consultants, Inc. 8000 South Chester St., Ste. 500 Centennial, Colorado 80112 Main: (303) 799-5091 Cell: (801) 559-4610

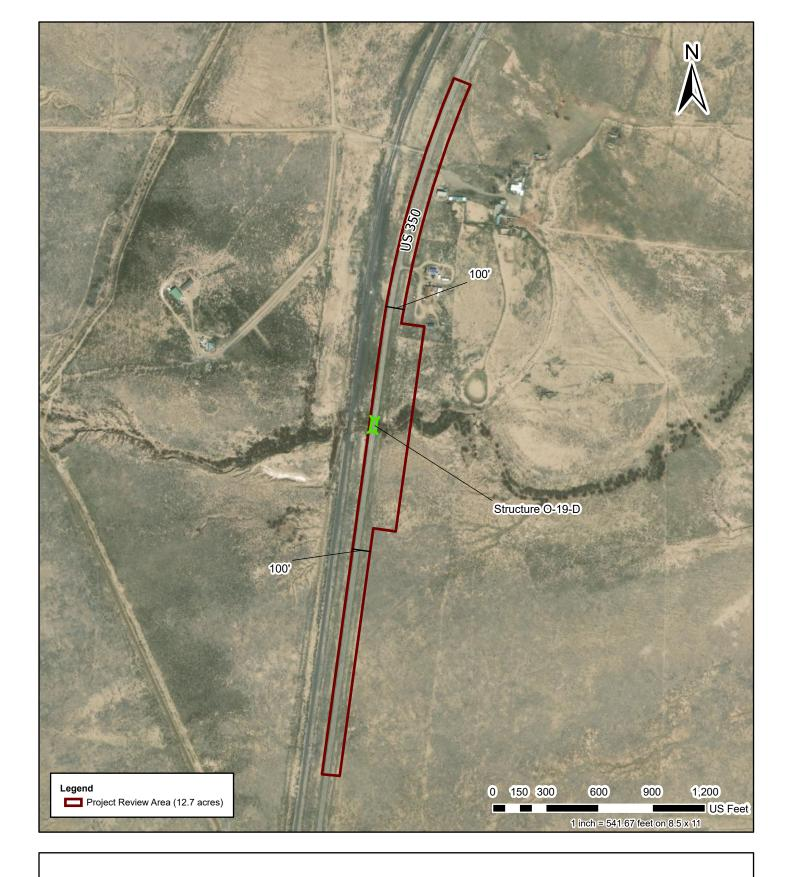
Figures



COLORADO DEPARTMENT OF TRANSPORTATION Region 2 Bridge Rebuild Project - Bridge O-19-D Desktop Analysis for Sensitive Environmental Resources



Data Source: Stanley Consultants, CDOT Image Source: ArcGIS Online, OpenStreetMap, World Street Map, World Topographic Map (no legends available)

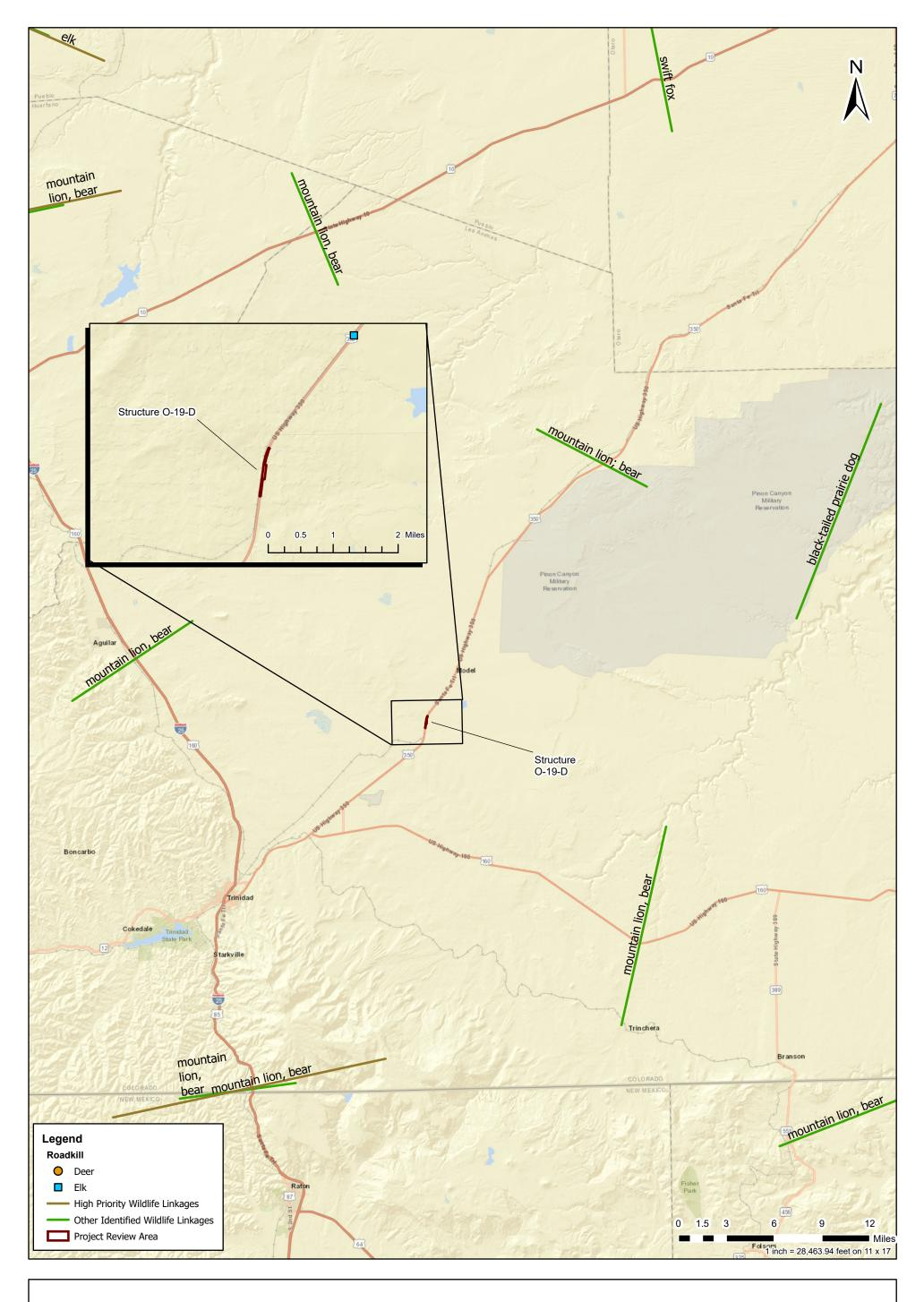


COLORADO DEPARTMENT OF TRANSPORTATION Region 2 Bridge Rebuild Project - Bridge O-19-D Desktop Analysis for Sensitive Environmental Resources

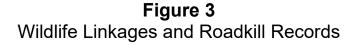
Figure 2
Project Review Area

Data Source: Stanley Consultants, Inc., CDOT Image Source: ArcGIS Online, World Imagery

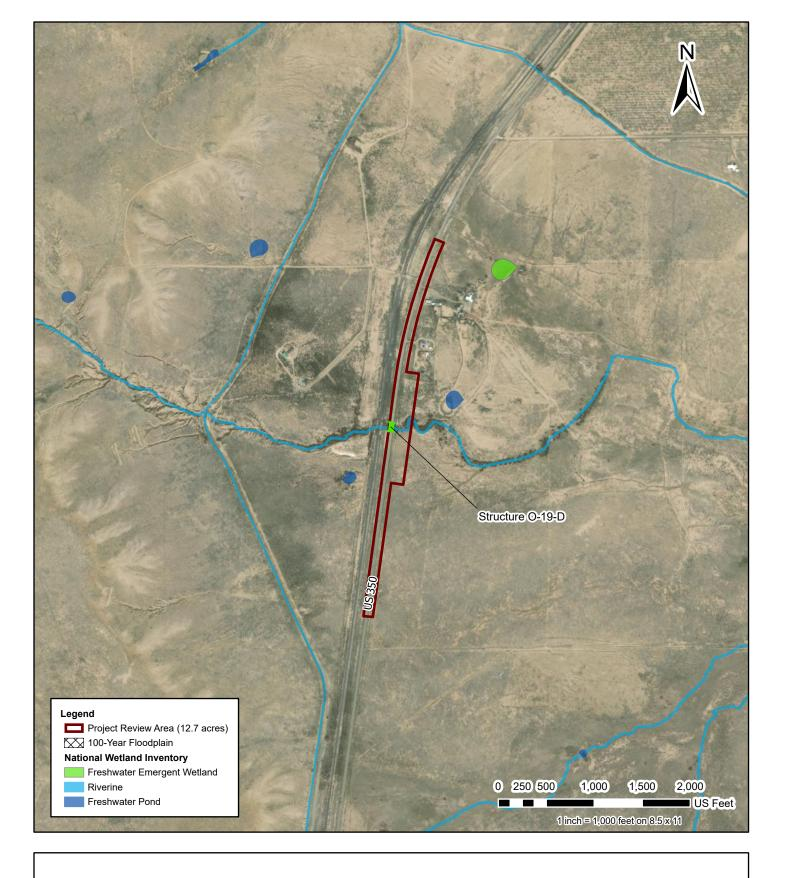




COLORADO DEPARTMENT OF TRANSPORTATION Region 2 Bridge Rebuild Project - Bridge M-21-C Desktop Analysis for Sensitive Environmental Resources





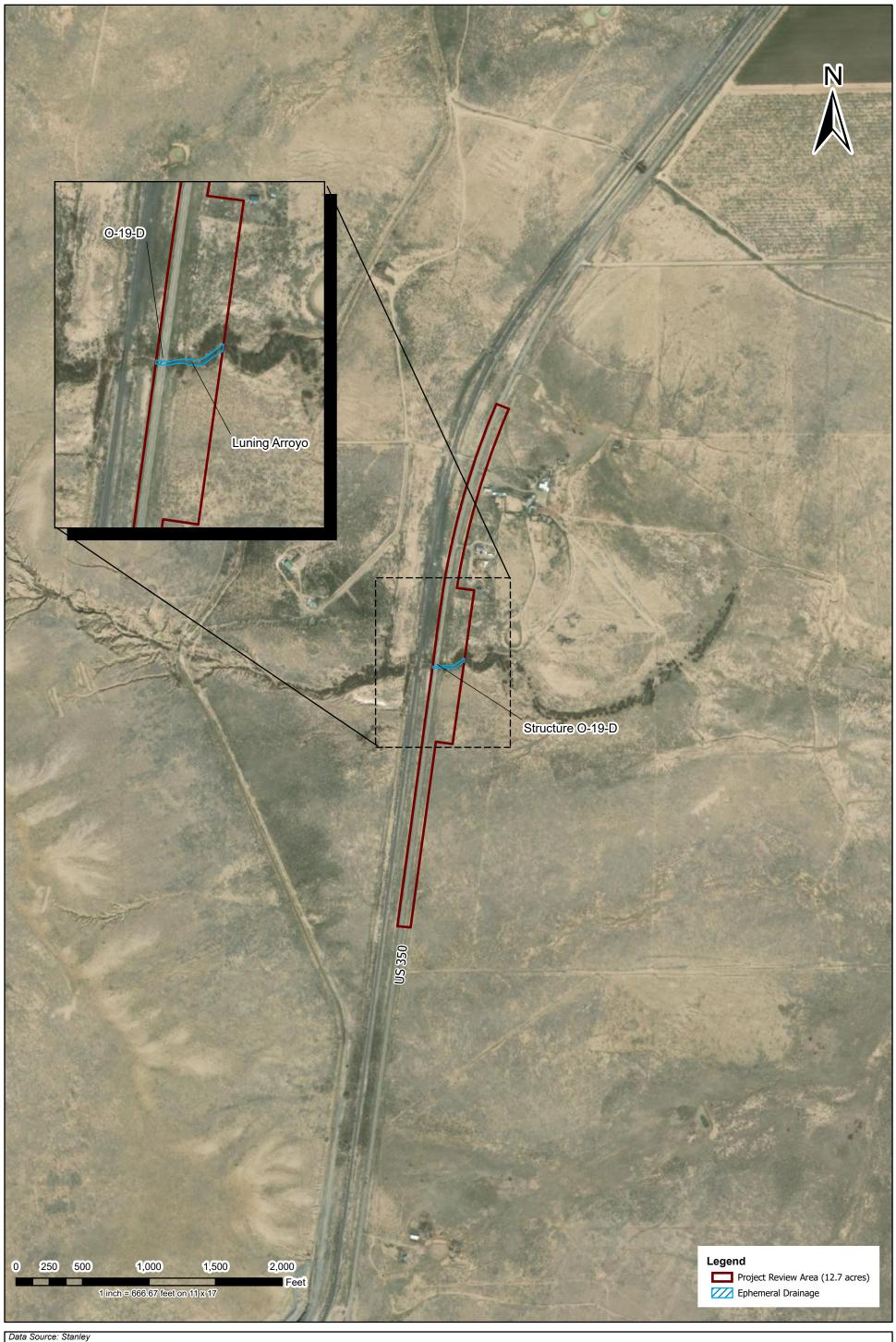


COLORADO DEPARTMENT OF TRANSPORTATION Region 2 Bridge Rebuild Project - Bridge O-19-D Desktop Analysis for Sensitive Environmental Resources

Figure 4Aquatic Resources



Data Source: Stanley Consultants, Inc., USFWS, FEMA, CDOT Image Source: ArcGIS Online, World Imagery



Data Source: Stanley Consultants, Inc., CDOT Image Source: ArcGIS Online, World Imagery

COLORADO DEPARTMENT OF TRANSPORTATION Region 2 Bridge Rebuild Project - Bridge O-19-D Desktop Analysis for Sensitive Environmental Resources



Figure 5
Potential Waters and Wetlands of the U.S.

Attachment A

Information for Planning and Consultation

IPaC

U.S. Fish & Wildlife Service

IPaC resource list

This report is an automatically generated list of species and other resources such as critical habitat (collectively referred to as *trust resources*) under the U.S. Fish and Wildlife Service's (USFWS) jurisdiction that are known or expected to be on or near the project area referenced below. The list may also include trust resources that occur outside of the project area, but that could potentially be directly or indirectly affected by activities in the project area. However, determining the likelihood and extent of effects a project may have on trust resources typically requires gathering additional site-specific (e.g., vegetation/species surveys) and project-specific (e.g., magnitude and timing of proposed activities) information.

Below is a summary of the project information you provided and contact information for the USFWS office(s) with jurisdiction in the defined project area. Please read the introduction to each section that follows (Endangered Species, Migratory Birds, USFWS Facilities, and NWI Wetlands) for additional information applicable to the trust resources addressed in that section.

Location

Las Animas County, Colorado



Local office

Colorado Ecological Services Field Office

(303) 236-4773

(303) 236-4005

MAILING ADDRESS

Denver Federal Center P.O. Box 25486

Denver, CO 80225-0486

PHYSICAL ADDRESS

JT FOR CONSULTATIO

134 Union Boulevard, Suite 670 Lakewood, CO 80228-1807

http://www.fws.gov/coloradoES http://www.fws.gov/platteriver

Endangered species

This resource list is for informational purposes only and does not constitute an analysis of project level impacts.

The primary information used to generate this list is the known or expected range of each species. Additional areas of influence (AOI) for species are also considered. An AOI includes areas outside of the species range if the species could be indirectly affected by activities in that area (e.g., placing a dam upstream of a fish population, even if that fish does not occur at the dam site, may indirectly impact the species by reducing or eliminating water flow downstream). Because species can move, and site conditions can change, the species on this list are not guaranteed to be found on or near the project area. To fully determine any potential effects to species, additional site-specific and project-specific information is often required.

Section 7 of the Endangered Species Act **requires** Federal agencies to "request of the Secretary information whether any species which is listed or proposed to be listed may be present in the area of such proposed action" for any project that is conducted, permitted, funded, or licensed by any Federal agency. A letter from the local office and a species list which fulfills this requirement can **only** be obtained by requesting an official species list from either the Regulatory Review section in IPaC (see directions below) or from the local field office directly.

For project evaluations that require USFWS concurrence/review, please return to the IPaC website and request an official species list by doing the following:

- 1. Draw the project location and click CONTINUE.
- 2. Click DEFINE PROJECT.
- 3. Log in (if directed to do so).
- 4. Provide a name and description for your project.
- 5. Click REQUEST SPECIES LIST.

Listed species¹ and their critical habitats are managed by the <u>Ecological Services Program</u> of the U.S. Fish and Wildlife Service (USFWS) and the fisheries division of the National Oceanic and Atmospheric Administration (NOAA Fisheries²).

Species and critical habitats under the sole responsibility of NOAA Fisheries are **not** shown on this list. Please contact <u>NOAA Fisheries</u> for <u>species under their jurisdiction</u>.

- Species listed under the <u>Endangered Species Act</u> are threatened or endangered; IPaC also shows species that are candidates, or proposed, for listing. See the <u>listing status page</u> for more information.
- 2. <u>NOAA Fisheries</u>, also known as the National Marine Fisheries Service (NMFS), is an office of the National Oceanic and Atmospheric Administration within the Department of Commerce.

The following species are potentially affected by activities in this location:

Mammals

NAME STATUS

Canada Lynx Lynx canadensis

the critical habitat.

There is **final** critical habitat for this species. Your location is outside

https://ecos.fws.gov/ecp/species/3652

Threatened

New Mexico Meadow Jumping Mouse Zapus hudsonius luteus There is final critical habitat for this species. Your location is outside the critical habitat.

https://ecos.fws.gov/ecp/species/7965

Endangered

Birds

NAME STATUS

Mexican Spotted Owl Strix occidentalis lucida

Threatened

There is **final** critical habitat for this species. Your location is outside the critical habitat.

https://ecos.fws.gov/ecp/species/8196

Critical habitats

Potential effects to critical habitat(s) in this location must be analyzed along with the endangered species themselves.

THERE ARE NO CRITICAL HABITATS AT THIS LOCATION.

Migratory birds

Certain birds are protected under the Migratory Bird Treaty Act 1 and the Bald and Golden Eagle Protection Act 2 .

Any person or organization who plans or conducts activities that may result in impacts to migratory birds, eagles, and their habitats should follow appropriate regulations and consider implementing appropriate conservation measures, as described below.

- 1. The <u>Migratory Birds Treaty Act</u> of 1918.
- 2. The Bald and Golden Eagle Protection Act of 1940.

Additional information can be found using the following links:

- Birds of Conservation Concern http://www.fws.gov/birds/management/managed-species/birds-of-conservation-concern.php
- Measures for avoiding and minimizing impacts to birds
 http://www.fws.gov/birds/management/project-assessment-tools-and-guidance/conservation-measures.php

8/18/2020 IPaC: Explore Location

 Nationwide conservation measures for birds http://www.fws.gov/migratorybirds/pdf/management/nationwidestandardconservationmeasures.pdf

MIGRATORY BIRD INFORMATION IS NOT AVAILABLE AT THIS TIME

Tell me more about conservation measures I can implement to avoid or minimize impacts to migratory birds.

Nationwide Conservation Measures describes measures that can help avoid and minimize impacts to all birds at any location year round. Implementation of these measures is particularly important when birds are most likely to occur in the project area. When birds may be breeding in the area, identifying the locations of any active nests and avoiding their destruction is a very helpful impact minimization measure. To see when birds are most likely to occur and be breeding in your project area, view the Probability of Presence Summary. Additional measures and/or permits may be advisable depending on the type of activity you are conducting and the type of infrastructure or bird species present on your project site.

What does IPaC use to generate the migratory birds potentially occurring in my specified location?

The Migratory Bird Resource List is comprised of USFWS <u>Birds of Conservation Concern (BCC)</u> and other species that may warrant special attention in your project location.

The migratory bird list generated for your project is derived from data provided by the <u>Avian Knowledge Network (AKN)</u>. The AKN data is based on a growing collection of <u>survey</u>, <u>banding</u>, <u>and citizen science datasets</u> and is queried and filtered to return a list of those birds reported as occurring in the 10km grid cell(s) which your project intersects, and that have been identified as warranting special attention because they are a BCC species in that area, an eagle (<u>Eagle Act</u> requirements may apply), or a species that has a particular vulnerability to offshore activities or development.

Again, the Migratory Bird Resource list includes only a subset of birds that may occur in your project area. It is not representative of all birds that may occur in your project area. To get a list of all birds potentially present in your project area, please visit the <u>AKN Phenology Tool</u>.

What does IPaC use to generate the probability of presence graphs for the migratory birds potentially occurring in my specified location?

The probability of presence graphs associated with your migratory bird list are based on data provided by the <u>Avian Knowledge Network (AKN)</u>. This data is derived from a growing collection of <u>survey</u>, <u>banding</u>, <u>and citizen</u> science datasets .

Probability of presence data is continuously being updated as new and better information becomes available. To learn more about how the probability of presence graphs are produced and how to interpret them, go the Probability of Presence Summary and then click on the "Tell me about these graphs" link.

How do I know if a bird is breeding, wintering, migrating or present year-round in my project area?

To see what part of a particular bird's range your project area falls within (i.e. breeding, wintering, migrating or year-round), you may refer to the following resources: The Cornell Lab of Ornithology All About Birds Bird Guide, or (if you are unsuccessful in locating the bird of interest there), the Cornell Lab of Ornithology Neotropical Birds guide. If a bird on your migratory bird species list has a breeding season associated with it, if that bird does occur in your project area, there may be nests present at some point within the timeframe specified. If "Breeds elsewhere" is indicated, then the bird likely does not breed in your project area.

What are the levels of concern for migratory birds?

8/18/2020 IPaC: Explore Location

Migratory birds delivered through IPaC fall into the following distinct categories of concern:

- 1. "BCC Rangewide" birds are <u>Birds of Conservation Concern</u> (BCC) that are of concern throughout their range anywhere within the USA (including Hawaii, the Pacific Islands, Puerto Rico, and the Virgin Islands);
- 2. "BCC BCR" birds are BCCs that are of concern only in particular Bird Conservation Regions (BCRs) in the continental USA; and
- 3. "Non-BCC Vulnerable" birds are not BCC species in your project area, but appear on your list either because of the <u>Eagle Act</u> requirements (for eagles) or (for non-eagles) potential susceptibilities in offshore areas from certain types of development or activities (e.g. offshore energy development or longline fishing).

Although it is important to try to avoid and minimize impacts to all birds, efforts should be made, in particular, to avoid and minimize impacts to the birds on this list, especially eagles and BCC species of rangewide concern. For more information on conservation measures you can implement to help avoid and minimize migratory bird impacts and requirements for eagles, please see the FAQs for these topics.

Details about birds that are potentially affected by offshore projects

For additional details about the relative occurrence and abundance of both individual bird species and groups of bird species within your project area off the Atlantic Coast, please visit the <u>Northeast Ocean Data Portal</u>. The Portal also offers data and information about other taxa besides birds that may be helpful to you in your project review. Alternately, you may download the bird model results files underlying the portal maps through the <u>NOAA NCCOS</u> <u>Integrative Statistical Modeling and Predictive Mapping of Marine Bird Distributions and Abundance on the Atlantic Outer Continental Shelf</u> project webpage.

Bird tracking data can also provide additional details about occurrence and habitat use throughout the year, including migration. Models relying on survey data may not include this information. For additional information on marine bird tracking data, see the <u>Diving Bird Study</u> and the <u>nanotag studies</u> or contact <u>Caleb Spiegel</u> or <u>Pam Loring</u>.

What if I have eagles on my list?

If your project has the potential to disturb or kill eagles, you may need to <u>obtain a permit</u> to avoid violating the Eagle Act should such impacts occur.

Proper Interpretation and Use of Your Migratory Bird Report

The migratory bird list generated is not a list of all birds in your project area, only a subset of birds of priority concern. To learn more about how your list is generated, and see options for identifying what other birds may be in your project area, please see the FAQ "What does IPaC use to generate the migratory birds potentially occurring in my specified location". Please be aware this report provides the "probability of presence" of birds within the 10 km grid cell(s) that overlap your project; not your exact project footprint. On the graphs provided, please also look carefully at the survey effort (indicated by the black vertical bar) and for the existence of the "no data" indicator (a red horizontal bar). A high survey effort is the key component. If the survey effort is high, then the probability of presence score can be viewed as more dependable. In contrast, a low survey effort bar or no data bar means a lack of data and, therefore, a lack of certainty about presence of the species. This list is not perfect; it is simply a starting point for identifying what birds of concern have the potential to be in your project area, when they might be there, and if they might be breeding (which means nests might be present). The list helps you know what to look for to confirm presence, and helps guide you in knowing when to implement conservation measures to avoid or minimize potential impacts from your project activities, should presence be confirmed. To learn more about conservation measures, visit the FAQ "Tell me about conservation measures I can implement to avoid or minimize impacts to migratory birds" at the bottom of your migratory bird trust resources page.



National Wildlife Refuge lands

Any activity proposed on lands managed by the <u>National Wildlife Refuge</u> system must undergo a 'Compatibility Determination' conducted by the Refuge. Please contact the individual Refuges to discuss any questions or concerns.

THERE ARE NO REFUGE LANDS AT THIS LOCATION.

Fish hatcheries

THERE ARE NO FISH HATCHERIES AT THIS LOCATION.

Wetlands in the National Wetlands Inventory

Impacts to <u>NWI wetlands</u> and other aquatic habitats may be subject to regulation under Section 404 of the Clean Water Act, or other State/Federal statutes.

For more information please contact the Regulatory Program of the local <u>U.S. Army Corps of Engineers District</u>.

Please note that the NWI data being shown may be out of date. We are currently working to update our NWI data set. We recommend you verify these results with a site visit to determine the actual extent of wetlands on site.

This location overlaps the following wetlands:

RIVERINE

R4SBC

A full description for each wetland code can be found at the National Wetlands Inventory website

Data limitations

The Service's objective of mapping wetlands and deepwater habitats is to produce reconnaissance level information on the location, type and size of these resources. The maps are prepared from the analysis of high altitude imagery. Wetlands are identified based on vegetation, visible hydrology and geography. A margin of error is inherent in the use of imagery; thus, detailed on-the-ground inspection of any particular site may result in revision of the wetland boundaries or classification established through image analysis.

The accuracy of image interpretation depends on the quality of the imagery, the experience of the image analysts, the amount and quality of the collateral data and the amount of ground truth verification work conducted. Metadata should be consulted to determine the date of the source imagery used and any mapping problems.

Wetlands or other mapped features may have changed since the date of the imagery or field work. There may be occasional differences in polygon boundaries or classifications between the information depicted on the map and the actual conditions on site.

Data exclusions

Certain wetland habitats are excluded from the National mapping program because of the limitations of aerial imagery as the primary data source used to detect wetlands. These habitats include seagrasses or submerged aquatic vegetation that are found in the intertidal and subtidal zones of estuaries and nearshore coastal waters. Some deepwater reef communities (coral or tuberficid worm reefs) have also been excluded from the inventory. These habitats, because of their depth, go undetected by aerial imagery.

Data precautions

Federal, state, and local regulatory agencies with jurisdiction over wetlands may define and describe wetlands in a different manner than that used in this inventory. There is no attempt, in either the design or products of this inventory, to define the limits of proprietary jurisdiction of any Federal, state, or local government or to establish the geographical scope of the regulatory programs of government agencies. Persons intending to engage in activities involving modifications within or adjacent to wetland areas should seek the advice of appropriate federal, state, or local agencies concerning specified agency regulatory programs and proprietary jurisdictions that may affect such activities.

FOR CONSUL

Attachment B

Bridge Assessment Guidance

APPENDIX B: Bridge Assessment Guidance

FHWA/State DOT/FRA

Preliminary Bat Assessment Guidelines for Bridges/Structures

DOT Environmental Division

Adapted from the Indiana Department of Transportation 2010 Bridge Inspection Manual and the Bernardin, Lochmueller and Associates 2007 document.

The guidelines in this document describe favorable characteristics of bridges/structures that may provide habitat for many bat species and preliminary indicators intended to determine if any bat species are using bridges/structures.

Individuals conducting reviews for bats must use the Bridge Assessment Form and must include a copy of the completed form in their project file. Individuals assessing bridges/structures should employ appropriate safety measures in conducting these reviews and avoid touching any bats. Recommended equipment include a flashlight (preferably a headlamp), hard hat, binoculars or spotting scope, digital camera, check list and a fine- to medium-point permanent marker or pen. It is advisable that individuals also consider having a dust mask, cellular phone, and boots if access beneath structures is desired. Easily removed, protective coveralls may be advisable if access requires crawling.

Bridge/Structure assessments conducted pursuant to the range-wide programmatic consultation are valid for one year from the date of the assessment. If a mist net or acoustic survey is used in place of the Bridge/Structure assessment protocols those surveys are typically valid for two years, but agencies should verify with the appropriate U.S. Fish and Wildlife Service (Service) Field Office. There is no requirement for a follow-up evaluation seven days prior to beginning construction provided the assessment or survey follows the required protocols.

Favorable Characteristics

Cracks in Concrete

Cracks in the concrete are used by bats as a foothold in roosting (Photo 1). In addition, some bats may be hidden from sight in wider cracks in the concrete and behind deteriorating concrete sections in the ceiling or walls. Look for cracking along support beams and inner walls especially below a fillet (a concrete filling between ceiling and vertical beam). During inspection, sounds may be heard coming from behind such cracks and/or expansion joints.

Expansion Joints (Bridges)

Expansion joints can provide protected cover for bats (Photos 2 and 3), but do not always provide habitat, depending upon whether they are obstructed by road debris or other blockages to use. If possible during the assessment, individuals should look into expansion joints or in other cracks with a flashlight. If joints are used by bats, often there will be guano under the joints (Photos 4-6), but not always, since the joint may be located over water.

Cave-like Environment

While assessing bridges or structures, look for dark environments that mimic cave-like conditions such as under the deck in the case of a bridge (Photos 12 and 13) or an attic in the case of a structure. This may involve crawling under low areas so a hard hat is recommended. Such places (e.g., a concrete bunker secreted into a hillside with an open front) provide protection from wind, rain, sleet, hail and predators. Bats do not roost near the ground where predators (cats, raccoons, etc.) can reach them. Roosting is usually at least 4 feet from the ground.

Large Rivers in Wide Floodplains (Bridges)

Many concrete bridges that span larger rivers in wide floodplains offer excellent areas for roosting, although bats are not restricted to using these sites. These areas tend to have an ample food supply and may also serve as historic flyways for bats during migration (i.e., March-May and September-November). These bridges may also offer opportunities for mating in late fall.

Preliminary Indicators of Bat Presence

The four indicators presented here document physical observations that can easily be made for individual structures. Each of these indicators should be considered on its own merits and the presence of even one of these on a bridge is enough documentation to confirm bat usage. If questions arise regarding interpretation of these indicators, individuals should contact the District Environmental Manager for clarification or assistance. (NOTE: Some of these indicators, visual and sound, will not be present during normal hibernation periods, as bats do not hibernate under bridges. Hibernation usually occurs between September and May, but contact your local USFWS Field Office for exact dates.)

Visual

Look for bats flying or roosting (hanging) during the assessment (Photo 1, 2, & 8). A flashlight or headlamp will be needed and binoculars may be necessary when viewing higher areas. If bats are present; record numbers as best as possible and their locations. Note any dead or injured bats. A sketch map would be helpful (can use bridge plan sheet as base for sketch). Thermal infrared cameras or emergence surveys can be used to document bat use.

Use of presence/absence summer surveys may also be used if the following apply:

- A presence/absence summer survey is already necessary because there will be tree removal associated with the project. The results of the presence/absence summer survey for a near-by project is not sufficient. The survey should be specific for the project in question.
- Survey points over water/edge of water (if there is a small stream) should be incorporated in the study plan.
- Survey points should be identified first based on the habitat on site then, if a point is not within 0.25 miles of a bridge, an additional level-of-effort is necessary. Either a survey point should be added within 0.25 miles, or the previous mentioned techniques (bridge inspection, emergence survey, thermal infrared cameras) should be used.
- o The Service Field Office is required to review the survey SOW.
- o If the bridge is within a known maternity colony home range a bridge assessment is required.

Sound

Listen for high pitched squeaking or chirping during the assessment and identify location(s) for later examination by DOT staff. This may be helpful in locating bats within deep cracks or open joints. A sketch map would be helpful.

Droppings (Guano)

Bat droppings are small (mouse-like in appearance but less regular) brown or black pellets (Photos 6 - 8). Older droppings may be gray in color. These droppings will accumulate on the ground, floor of a covered bridge or on structural components below where bats roost. Droppings may also adhere to support beams and walls below roosts.

Note bat droppings and their location. Check under likely roosting spots such as cracks, cave-like areas, and expansion joints. If guano is present, the inspector may wish to wear a dust mask. Also, it is advisable to wear rubber boots to minimize tracking of any guano into vehicle(s) and other places.

Staining

Stains may appear wet and are usually found in dark places. Look for four to six inch wide dark stains located on concrete support beams and walls immediately below the ceiling of the bridge, and beneath joints (Photos 8 - 11).

<u>Literature Cited</u>

- Bernardin, Lochmueller, and Associates, Inc. 2007. Bridge Inspection Checklist for Bats. Unpublished. Evansville, Indiana.
- Indiana Department of Transportation. 2012. INDOT Bridge Inspection Manual. Indiana. Available from: http://www.in.gov/dot/div/contracts/standards/bridge/inspector_manual/index.htm.
- Keeley, Brian W. and Merlin D. Tuttle. 1999. <u>Bats in American Bridges</u>. Bat Conservation International, Inc, , Austin, TX. Resource Publication No. 4, 41 pp.

Photos *





Photo 1: Bats hanging from cracks along Support beams

Photo 2: Visible bats within an expansion joint





Photo 3: Example of open concrete joint used by bats Photo 4: Guano deposits visible from bridge deck, on top of pier



Photo 5: Guano deposit on pier, obscuring structural features.



Photo 6: Bat Guano on Riprap





Photo 7: Staining along longitudinal joint. Note Photo 8: Staining on underside of expansion joint from bat use. guano deposits on the ground.



Photo 9: Staining on sides of pier caps



Photo 10: Guano staining on side of pier



Photo 11: Bats Roosting & Associated Staining



Photo 12 and 13: Bridge Design Mimicking "Cave-like" Atmosphere



Photo 14: NLEBs Roosting Under a Timber Decked Bridge

^{*} Photos courtesy of Tom Cervone, Bernardin, Lochmueller and Associates, Jeff Gore, Florida Fish and Wildlife Conservation Commission, Rick Reynolds, Virginia Department of Game and Inland Fisheries, and Kraig McPeek, U.S. Fish & Wildlife Service.

APPENDIX D: Bridge/Structure Assessment Form

Water Body

Bridge Assessment Form

This form will be completed and submitted to the District Environmental Manager by the Contractor prior to conducting any work below the deck surface either from the underside, from activities above that bore down to the underside, or that could impact expansion joints, from deck removal on bridges, or from structure demolish. Each bridge/structure to be worked on must have a current bridge inspection. Any bridge/structure suspected of providing habitat for any species of bat will be removed from work schedules until such time that the DOT has obtained clearance from the US Fish and Wildlife Service, if required. Additional studies may be undertaken by the DOT to determine what species may be utilizing structures prior to allowing any work to proceed.

Route:	County:	Federal	Bat Indicators								
		Structure ID:	Check all	Check all that apply. Presence of one or more indicators is sufficient evidence that bats may be using the structure.							
			Visual	Sound	Droppings	Staining	Notes: (e.g., number & species of bats, if known. Include the results of thermal, emergent, or presence/absence summer survey)				

Date/Time of Inspection

Areas Inspected (Check all that apply)

DOT Project #

Bridges	Culverts/Other Structures	Summary Info (circle all that apply)			
All vertical crevices sealed at the top and 0.5-1.25" wide & ≥4" deep	Crevices, rough surfaces or imperfections in concrete	Human disturbance or traffic under bridge/in culvert or at the structure	High	Low	None
All crevices >12" deep & not sealed	Spaces between walls, ceiling joists	Possible corridors for netting	None/poor	Marginal	excellent

All guardrails		Evidence of bats using bird	Yes	No	
		nests, if present?			
All expansion joints					
Spaces between concrete end walls					1
and the bridge deck					
Vertical surfaces on concrete I-					
beams					

Assessment Conducted By:	Signature(s):
District Environmental Use Only:	Date Received by District Environmental Manager:

DOT Bat Assessment Form Instructions

- 1. Assessments must be completed a minimum of 1 year prior to conducting any work below the deck surface on all bridges that meet the physical characteristics described in the Programmatic Informal Consultation, regardless of whether assessments have been conducted in the past. **Due to the transitory nature of bat use, a negative result in one year does not guarantee that bats will not use that structure in subsequent years.**
- 2. Legible copies of this document must be provided to the District Environmental Manager within two (2) business days of completing the assessment. Failure to submit this information will result in that structure being removed from the planned work schedule.
- 3. Any bridge/structure suspected of providing habitat for any species of bat will be removed from work schedules until such time that the DOT has obtained clearance from the USFWS, if required. Additional studies may be undertaken by the DOT to determine what species may be utilizing each structure identified as supporting bats prior to allowing any work to proceed.
- 4. Estimates of numbers of bats observed should be place in the Notes column.
- 5. Any questions should be directed to the District Environmental Manager.

Attachment C

Hazardous Waste Memorandum

COLORADO DEPARTMENT OF TRANSPORTATION	Region: 2	Project No.: 29715						
INITIAL SITE ASSESSMENT (ISA)	Route ID:	Project Code (SA#):						
Project Description								
Project Name: Bridge O-19-D								
Milepost Begin: 10 Milepost End: 11 County: Las Animas								
Location: US Route 350								
Main Project Elements: Bridge/Culvert Replacement								
Project Features (Check if applies)								
Structure Acquisition	lification	Structure Demolition						
New ROW Easements		Utility Relocation						
Excavation/Drilling Disturbance dept	,	☐ Dewatering						
Gw Anticipated: Depth to gw (if kr	nown): ft	Gw flow direction (if known):						
Records Review & Interview(s)								
The following records/sources were used in this asses	sment ('No' is implied if u	nchecked):						
ASTM Standard Environmental Record Sources	□OPS □CDPHE □	CDOT Internal Database Date:						
☐ASTM Standard Environmental Record Sources ☐ASTM Standard Search Radii or ☐Modified Search		JCDOT IIItemai Database Date.						
□ Previous Environmental Reports/CDOT Files:	i Nauli.							
Other Files/Databases (Assessor, Fire dept., Buildin	ng Planning etc.): EnviroN	lanner USGS TonoViewer						
Source i mod/Battabadda (/todoccool, i mo dopti, Battali	.g,ag, e.e./. 	iappor, coco reperienci						
Topographic Map(s)	⊠Historic – year(s): 1892	, 1893, 1897, 1954, 1955, 1958, 1959,						
1970, 1982, 1988, 2010, 2 013, 2016, 2019								
Aerial Photograph(s) ☐Current – date: ☐H	Historic – year(s): 10/14/20 1	15						
Sanborn Map(s) – year(s):								
☐Local Street Directories – year(s):								
Historic Land use(s) within the project area (if known): Ranchland								
,								
Interviews (Names/Title/Date/Comments):								
Site Reconnaissance & Description								
If 'No' document the reason:								
Project area and land use(s) description:								
Bridge and CDOT right-of-way, 2000 ft each side of the bridge								
□ Industrial □ Light Industrial □ Commercial □ Residential □ Agricultural □ Undeveloped ☒ Other:								
Adjacent land use(s) description:								
Railroad easement, ranchlands, some residences								
☐Industrial ☐Light Industrial ☐Commercial ☐Residential ☐Agricultural ☐Undeveloped ☐ Other:								

Potential Environmental Concerns on the immediate project area or directly adjacent to it (Select from dropdown menu – Yes, No, Expected, or Unknown)

Potential Environmental Concern	Project	Adjacent	Potential Environmental Concern	Project	Adjacent
	Area Area			Area	Area
Evidence of underground tanks	Na	No	Protected/fenced/placarded	Nia	Nia
(pipes, vents, fill caps, etc.)	No		area(s)	No	No
Aboveground storage tank(s)	No	Yes	Liquid waste (pits, ponds, etc.)	No	No
Monitoring/water well(s)	No	No	Oil sheen (soil/water)	No	No
Electrical/transformer Equipment	No	No	Oil/gas well(s)	No	no
Cistern(s), sump(s) drain(s)	No	No	Mine tailings/waste	No	No

Project Adiacent Project Adjacent Potential Environmental Concern Potential Environmental Concern Area Area Area Area No **Expected** Painted/preserved material(s) No No Barrel(s), drum(s), container(s) Stockpile, surface trash, debris No No Odor No No Exposed/buried landfill No No Chemical storage No No **Batteries** Suspect asbestos containing No No No No material Surface staining Suspected methamphetamine No No No No lab Stressed vegetation No No Railroad No Yes Findings/Conclusions: Are known hazardous or other waste sites on or adjacent to the project area, which may affect the project? No Explain: No known hazardous waste sites are identified on or adjacent to the project area. Recommendations: Modified CDOT ⊠ Additional Materials Management Plan ☐Force Account Specification(s) Assessment/Investigation* Explain: The railroad and the aboveground storage tanks could lead to potential contamination of the soil in the area of the bridge and easement. A site just north of 2000 foot radius has an NDPES permit for water/sewer/pipeline/communications/power line construction. Prior to any underground disturbance, a utility locate should be conducted to determine if any utilities are in the area. Additional work must be approved by CDOT. Attachments: NPDES permitted site north of the bridge □ Environmental Database Map Modified CDOT Specification(s) General Plan Note(s) Maps & Figures Historic Topographic Maps, site location map Agency File Data Completed by (Name and Title): Jimmy Wiesbrock - Environmental Scientist

Revised (if necessary):

Potential Environmental Concerns on the immediate project area or directly adjacent to it

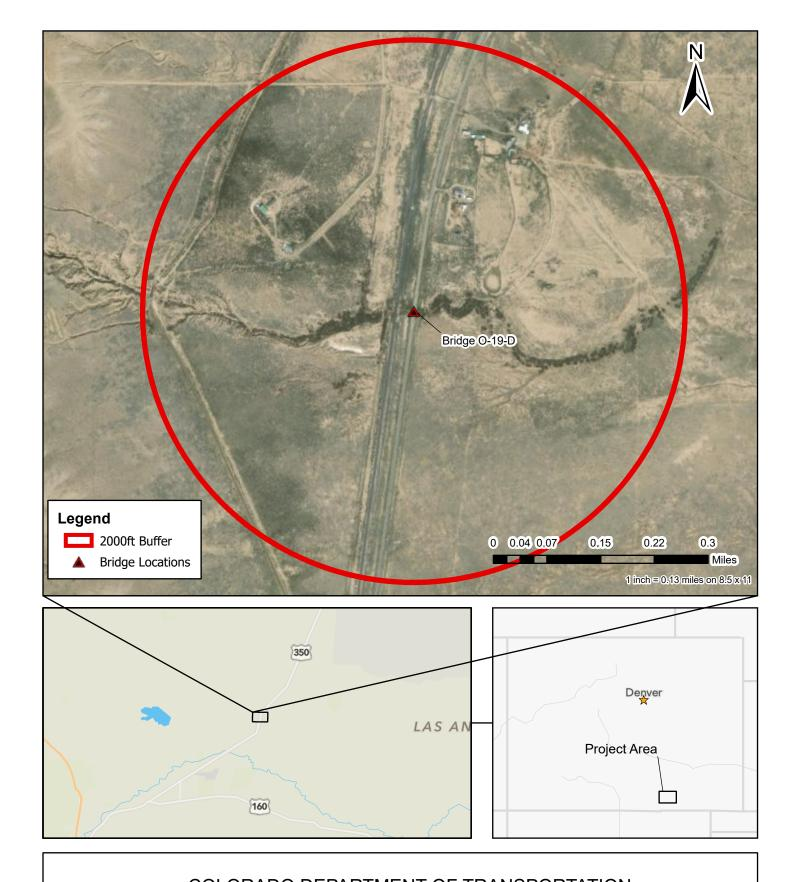
Date:

CDOT Environmental Project Manager Approval: ______

(Select from dropdown menu – Yes, No, Expected, or Unknown)

Date:

Signature:



COLORADO DEPARTMENT OF TRANSPORTATION Region 2 Bridge Rebuild Project - Bridge O-19-D Desktop Analysis for Sensitive Environmental Resources

> Figure 1 Site Location Map



